

Existing pump station for the Shapleigh School

	Source Set Detail	Hard States, Hanhal USD, USDS, Alls, Baltimping, Armanic, 164, 155, extension, and the 64	3 Usor Ca
PROJECT NO.	20140119	EXISTING DEVELOPMENT &	FIGU
DRAWN:	JULY 2014	PROPOSED SEWERING PLAN	
DRAWN BY:	BW		
CHECKED BY:	DTP	ROUTE 236 SEWER EXTENSION PROJECT	
and the second sec			1

CHECKED BY:	DTP	RC
FILE NAME:		
	EID - Figure 2.mxd	

and a farmer and a second

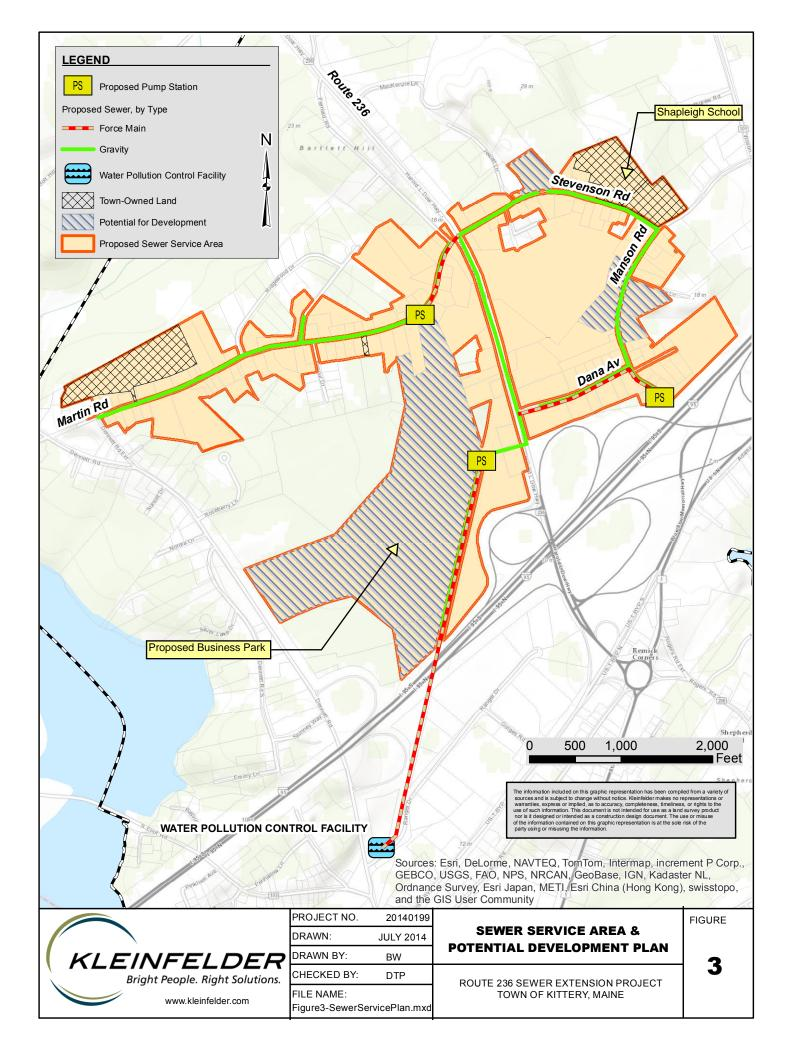
OUTE 236 SEWER EXTENSION PROJECT TOWN OF KITTERY, MAINE

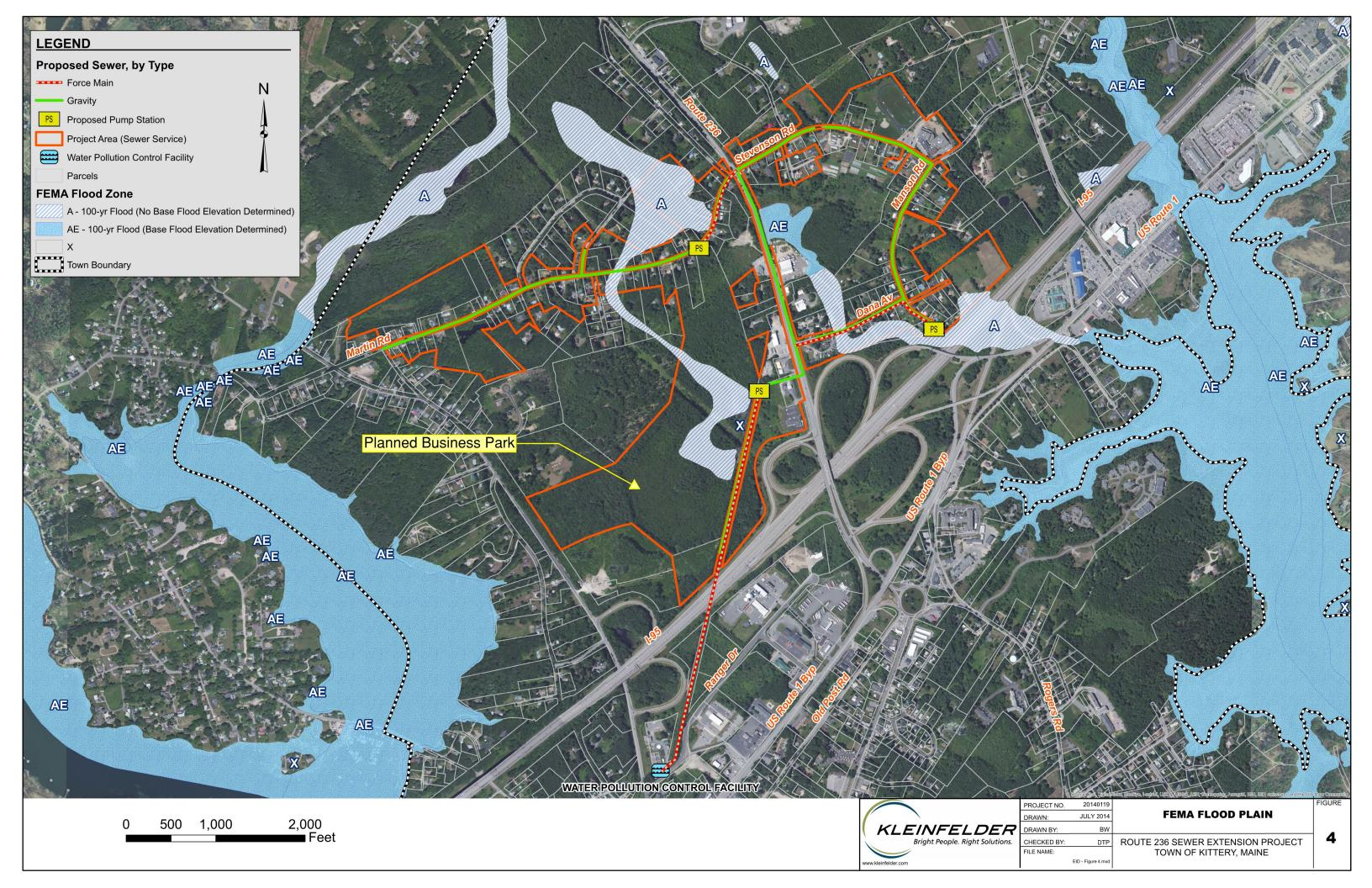
And a start of the start of the

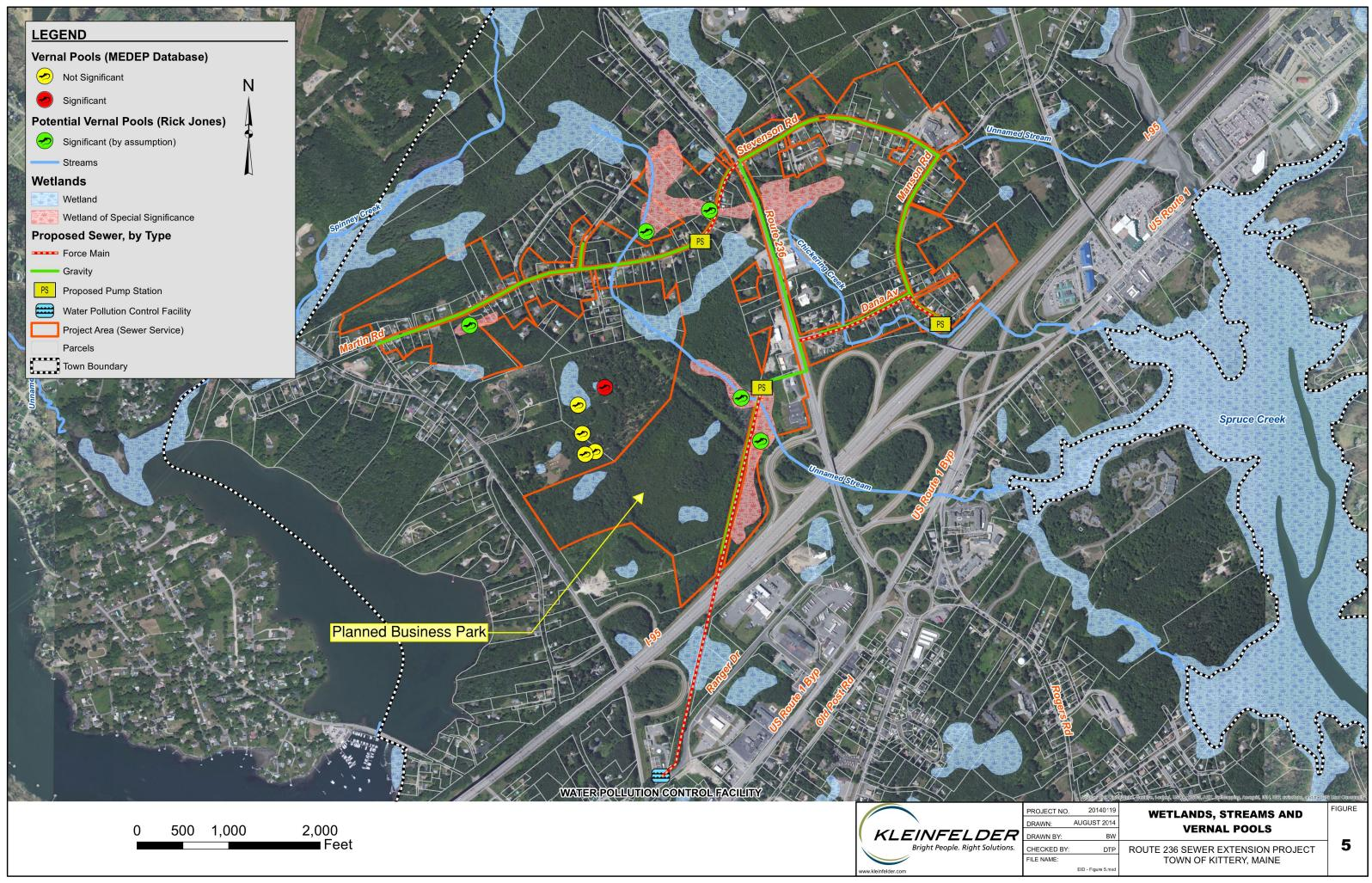
E

errar?

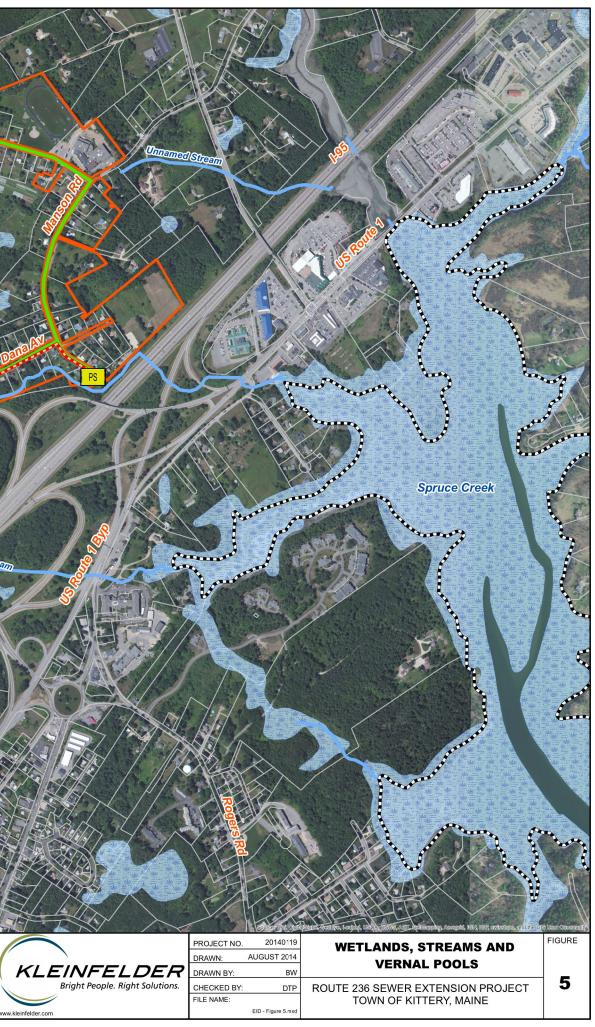
Summer of

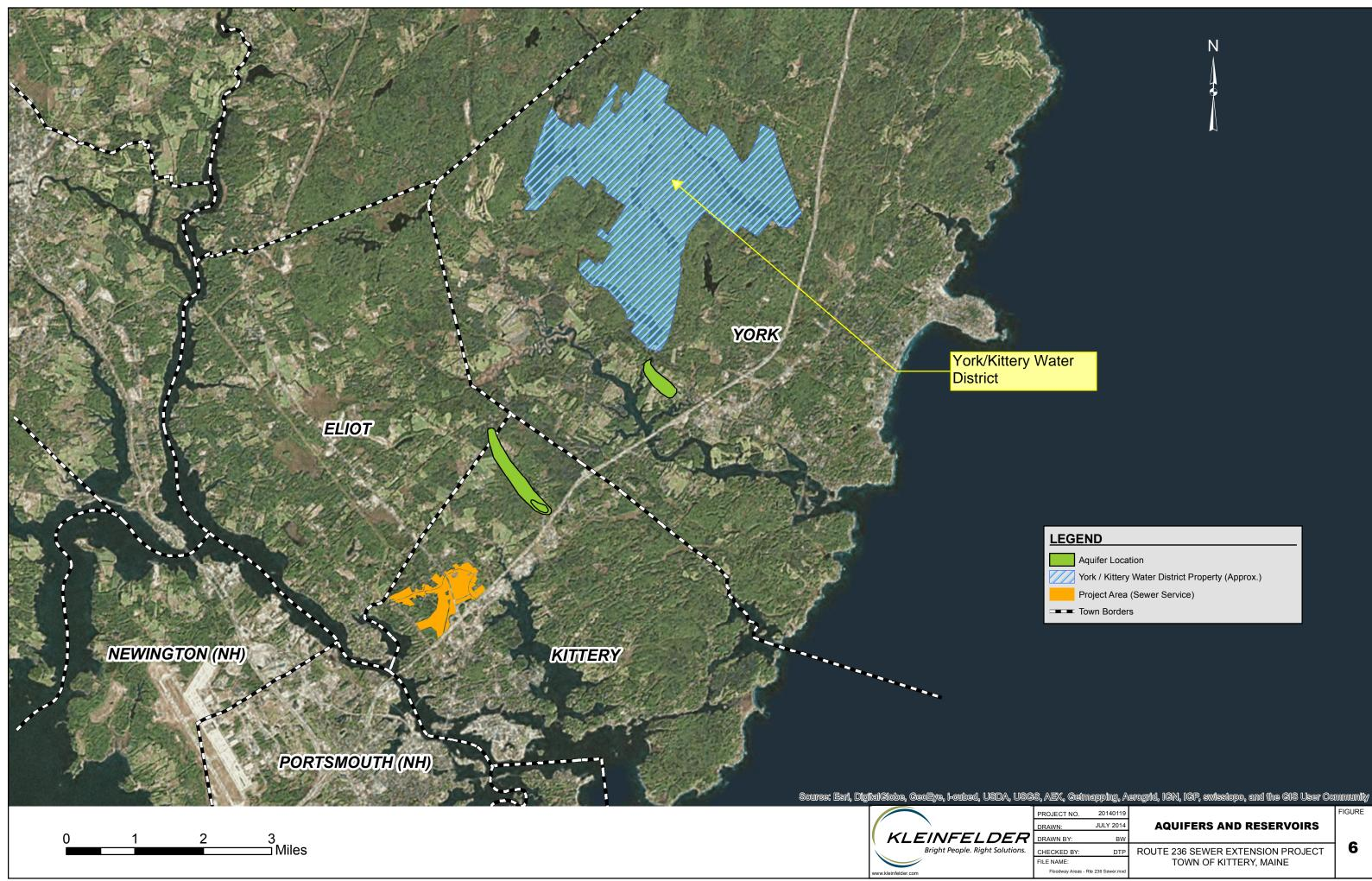










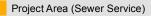




LEGEND

Aquifer Location

York / Kittery Water District Property (Approx.)



Town Borders

	PROJECT NO.	20140119		FIGURE
	DRAWN:	JULY 2014	AQUIFERS AND RESERVOIRS	
R	DRAWN BY:	BW		
ns.	CHECKED BY:	DTP	ROUTE 236 SEWER EXTENSION PROJECT	6
	FILE NAME:		TOWN OF KITTERY, MAINE	
	Floodway Areas - F	Rte 236 Sewer.mxd		

