Town of Kittery Shore & Harbor Planning

Purpose: To create a "shore and harbor" appendix to the Town's growth management document.

Schedule: Needs to be complete by December 31st.



Town of Kittery Shore & Harbor Planning

Project Funding: Funded in large part by the State of Maine, though a Shore and Harbor Planning Grant from the Maine Coastal Program



Town of Kittery Shore & Harbor Planning


Tonight's Public Forum

- Welcome and Introductions
- Inventory of Resources
- Brainstorming
- Break
- Small Group Activities
- Report Out
- Next Steps/Closing



Harbor History

Settlement around the natural harbor of the Piscataqua River estuary began about 1623. Kittery was incorporated in 1647, and is generally considered the oldest incorporated town in Maine. Fishing, shipbuilding and shipping of cargo were the mainstays of the early economy.



Tonight's Focus will be on Public Facilities – although we acknowledge the role of private facilities.





Frisbee Pier / Pepperell Cove






Government Pier





Fort Foster Pier





Boat Launching Ramps – Traip, Pepperell Cove






Beaches: Fort Foster and Seapoint





Braveboat Harbor, Spruce Creek, Rice Avenue, Eagle Point, Isles of Shoals





Commercial Fishing

20 to 30 lobstermen

2-3 scallopers

Draggers and gilnetters generally use Portsmouth facilities



Shellfish and Aquaculture

 Closed from Memorial Bridge to Fort Foster Pier, and at Isles of Shoals

Aquaculture above Memorial Bridge





Dredging

- Corps of Engineers role
- Environmental Impacts
- Regulatory Approvals
- Disposal of Dredge Spoils
- Funding

